Millstone Hill experiment choices

67 meter zenith antenna and a 46 meter fully steerable antenna



Latitude: 42.61°

Longitude: 288.51°

Experiment Type A: Wide Field Scanning

Vertical profiles [zenith], regional vectors [45 deg elevation], wide field scans [6 deg elevation)

MISA fixed positions on either side of magnetic meridian

E, F region

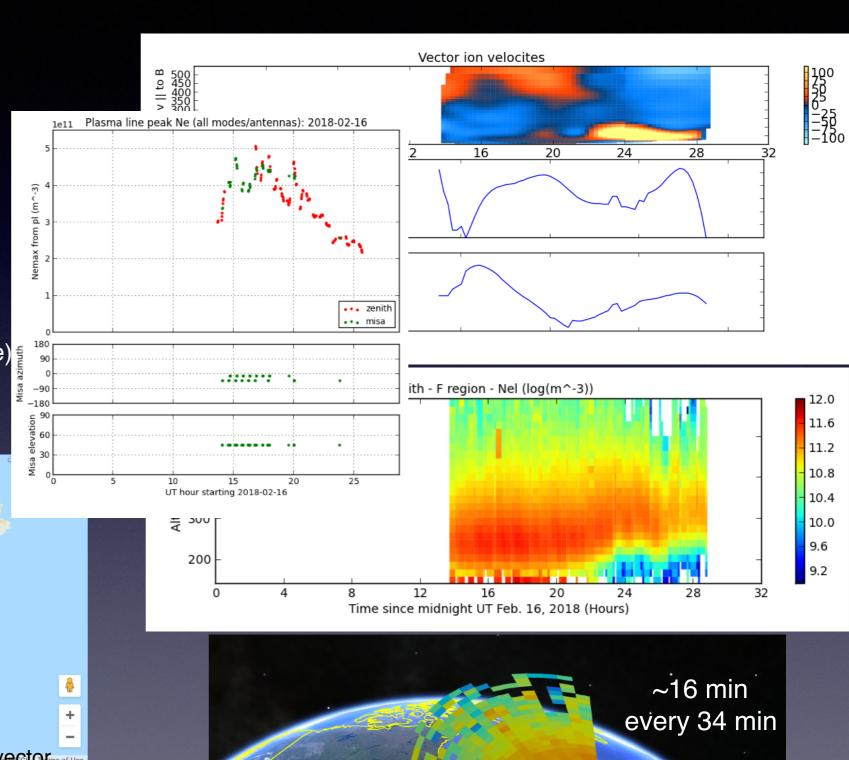
F2 peak high accuracy Langmuir mode electron density available (daytime ionosphere)

Experiment cycle time = \sim 34 minutes



circle (F region altitudes)

Zenith: 3 minutes
MISA scans: 35 seconds / 5 degrees
MISA fixed positions: 3 minutes



Experiment Type B: Regional Vector + Topside

Vertical profiles [zenith], regional measurements [45 deg elevation]

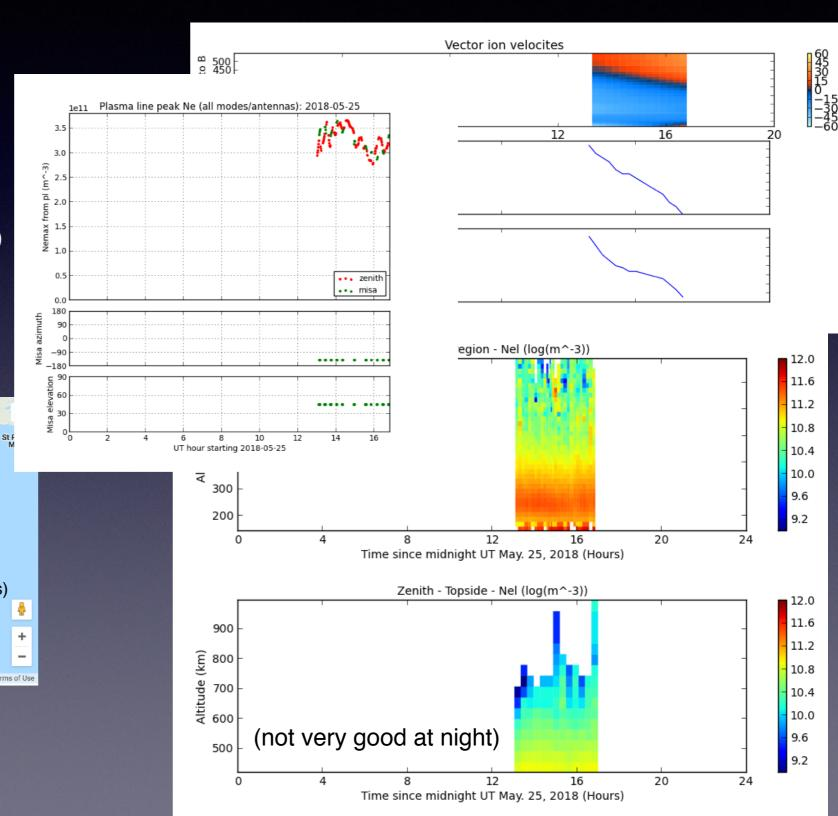
E, F region, topside ionosphere

F2 peak high accuracy Langmuir mode electron density available (daytime ionosphere)

Experiment cycle time = \sim 18 minutes



Zenith: 3 minutes
MISA fixed positions: 3 minutes



Experiment Type C: Vertical + Up B

Vertical profiles [zenith; 1.5 minutes], fixed pointing up B [MISA; 1.5 minutes]

E, F region ionosphere

F2 peak high accuracy Langmuir mode electron density available (daytime)

Experiment cycle time = \sim 3 minutes

Quebec City/

Montreal

New York

Philadelphia

VERMON1

Ottawa

NEW YORK

PENNSYLVANIA

NEW

F region altitudes:

diff between vertical and up B

Map data @2018 Google, INEGI Terms of Use

Мар

ago

INDIANA

ndianapolis

a dville gle

KENTUCKY

Satellite

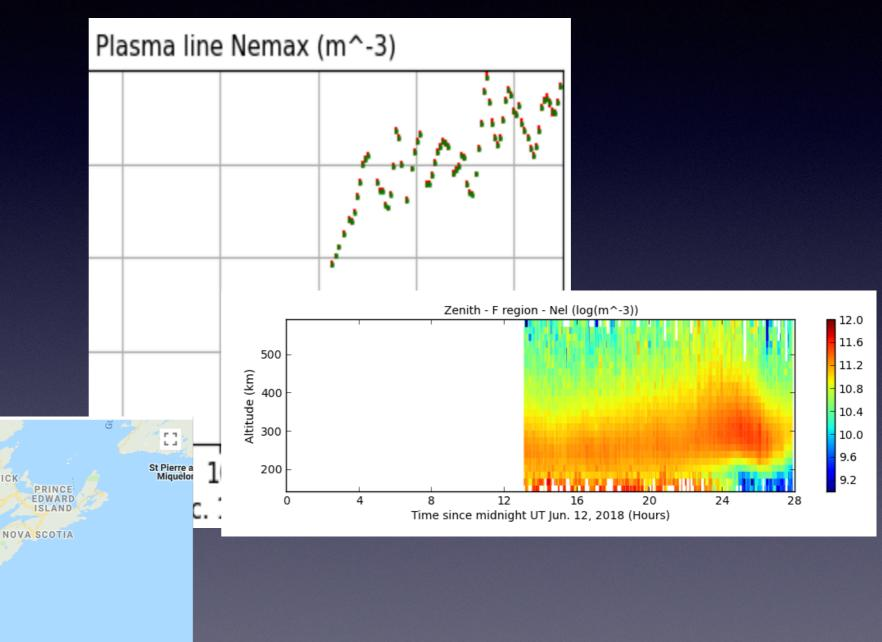
MICHIGAN

Detroit

Toronto

VIRGINIA

VIRGINIA



Zenith: 3 minutes MISA up B: 3 minutes